# 期數的鳥瞰照片



● LOCATION OF THE PHASE 期數的位置

Survey and Mapping Office, Lands Department, The Government of HKSAR © Copyright reserved - reproduction by permission only.

香港特別行政區政府地政總署測繪處◎版權所有,未經許可,不得複製。

The aerial photograph is provided by the Hong Kong GeoData Store and intellectual property rights are owned by the Government of the HKSAR. © 航空照片由香港地理數據站提供,香港特別行政區政府為知識產權擁有人。

Adopted from part of the aerial photograph taken by the Survey and Mapping Office, Lands Department at a flying height of 6,900 feet, photo No. E143368C, date of flight: 3rd December 2021.


摘錄自地政總署測繪處在6,900呎的飛行高度拍攝之鳥瞰照片,照片編號E143368C,飛行日期: 2021年12月3日。

#### Notes

- 1. Copy of the aerial photograph of the Phase is available for free inspection at the sales offices during opening hours.
- 2. The aerial photograph may show more than the area required under the Residential Properties (First-hand Sales) Ordinance due to technical reason that the boundary of the Phase is irregular.

- 1. 期數的鳥瞰照片之副本可於售樓處開放時間內免費查閱。
- 2. 由於期數的邊界不規則的技術原因,此照片所顯示之範圍可能多於《一手住宅物業銷售條例》所要求顯示之範圍。

# 期數的鳥瞰照片



● LOCATION OF THE PHASE 期數的位置

Survey and Mapping Office, Lands Department, The Government of HKSAR ©Copyright reserved - reproduction by permission only.

香港特別行政區政府地政總署測繪處◎版權所有,未經許可,不得複製。

The aerial photograph is provided by the Hong Kong GeoData Store and intellectual property rights are owned by the Government of the HKSAR. © 航空照片由香港地理數據站提供,香港特別行政區政府為知識產權擁有人。

Adopted from part of the aerial photograph taken by the Survey and Mapping Office, Lands Department at a flying height of 6,900 feet, photo No. E143369C, date of flight: 3rd December 2021.


摘錄自地政總署測繪處在6,900呎的飛行高度拍攝之鳥瞰照片,照片編號E143369C,飛行日期: 2021年12月3日。

#### Nlotar

- 1. Copy of the aerial photograph of the Phase is available for free inspection at the sales offices during opening hours.
- 2. The aerial photograph may show more than the area required under the Residential Properties (First-hand Sales) Ordinance due to technical reason that the boundary of the Phase is irregular.

- 1. 期數的鳥瞰照片之副本可於售樓處開放時間內免費查閱。
- 2. 由於期數的邊界不規則的技術原因,此照片所顯示之範圍可能多於《一手住宅物業銷售條例》所要求顯示之範圍。

# 期數的鳥瞰照片



Adopted from part of the aerial photograph taken by the Survey and Mapping Office, Lands Department at a flying height of 6,900 feet, photo No. E144797C, date of flight: 11th January 2022.

摘錄自地政總署測繪處在6,900呎的飛行高度拍攝之鳥瞰照片,照片編號E144797C,飛行日期: 2022年1月11日。

 LOCATION OF THE PHASE 期數的位置

### This blank area falls outside the coverage of the relevant Aerial Photograph 鳥瞰照片並不覆蓋本空白範圍

Survey and Mapping Office, Lands Department, The Government of HKSAR ©Copyright reserved - reproduction by permission only.

香港特別行政區政府地政總署測繪處◎版權所有,未經許可,不得複製。


The aerial photograph is provided by the Hong Kong GeoData Store and intellectual property rights are owned by the Government of the HKSAR. © 航空照片由香港地理數據站提供,香港特別行政區政府為知識產權擁有人。

#### Notes

- 1. Copy of the aerial photograph of the Phase is available for free inspection at the sales offices during opening hours.
  - 2. The aerial photograph may show more than the area required under the Residential Properties (First-hand Sales) Ordinance due to technical reason that the boundary of the Phase is irregular.

- 1. 期數的鳥瞰照片之副本可於售樓處開放時間內免費查閱。
- 2. 由於期數的邊界不規則的技術原因,此照片所顯示之範圍可能多於《一手住宅物業銷售條例》所要求顯示之範圍。

# 期數的鳥瞰照片



Adopted from part of the aerial photograph taken by the Survey and Mapping Office, Lands Department at a flying height of 6,900 feet, photo No. E144798C, date of flight: 11th January 2022.

摘錄自地政總署測繪處在6,900呎的飛行高度拍攝之鳥瞰照片,照片編號E144798C,飛行日期: 2022年1月11日。

● LOCATION OF THE PHASE 期數的位置

Survey and Mapping Office, Lands Department, The Government of HKSAR ©Copyright reserved - reproduction by permission only.

香港特別行政區政府地政總署測繪處◎版權所有,未經許可,不得複製。

The aerial photograph is provided by the Hong Kong GeoData Store and intellectual property rights are owned by the Government of the HKSAR. © 航空照片由香港地理數據站提供,香港特別行政區政府為知識產權擁有人。

#### Notes

- 1. Copy of the aerial photograph of the Phase is available for free inspection at the sales offices during opening hours.
- 2. The aerial photograph may show more than the area required under the Residential Properties (First-hand Sales) Ordinance due to technical reason that the boundary of the Phase is irregular.

- 1. 期數的鳥瞰照片之副本可於售樓處開放時間內免費查閱。
- 2. 由於期數的邊界不規則的技術原因,此照片所顯示之範圍可能多於《一手住宅物業銷售條例》所要求顯示之範圍。